

DEPARTMENT OF THE ARMY SAVANNAH DISTRICT, CORPS OF ENGINEERS 100 W. OGLETHORPE AVENUE SAVANNAH, GEORGIA 31401-3640

MARCH 2 6 2015

Regulatory Division SAS-2011-00086

JOINT PUBLIC NOTICE Savannah District/State of Georgia

The Savannah District has received an application for a Department of the Army Permit, pursuant to Section I0 of the Rivers and Harbors Act of I899 (33 U.S.C. 403) and Section 404 of the Clean Water Act (33 U.S.C. I344), as follows:

Application Number: SAS-2011-00086

Applicant: Mr. Jim Candler

Georgia Power Company

2480 Maner Road

Atlanta, Georgia 30339

Agent: Mr. Mark Ballard

Ecological Solutions, Inc 630 Colonial Park Drive Roswell, Georgia 30075

Location of Proposed Work: The project site is located on the north side of the Diamond Causeway across Skidaway Narrows and onto Skidaway Island in Chatham County, Georgia (Latitude 31.94440, Longitude -81.06037).

Description of Work Subject to the Jurisdiction of the U.S. Army Corps of Engineers: To impact approximately 0.51 acre of tidally influenced wetlands for the construction of an approximately 1,533-foot long permanent access road to reestablish Georgia Power's ability to inspect, maintain, and repair a segment of the Ferguson Avenue - Skidaway Island Transmission Line from Structure 36 through 39. Approximately 0.37 acre of tidal wetland impact would be in recently restored salt marsh at a former location of an earthen bridge approach. A jurisdictional determination is pending. To mitigate for the fill of approximately 0.51 acre of tidally influenced jurisdictional wetlands, the applicant has proposed the purchase of 5.1 wetland credits from Ogeechee River Mitigation Bank. In addition, the applicant proposes to allocate funds to Skidaway Island State Park to offset impacts Essential Fish Habitat.

BACKGROUND

Skidaway Island transmission line is the sole source of electricity to Skidaway Island and the island's approximately 8,500 residents. Georgia Power requires access at four key structures along the transmission line for maintenance and inspection purposes (structures 36, 37, 38 and 39). Historically, access to these structures was gained using a pre-existing fill approach for the draw bridge, on-site uplands, and temporary mats. GDOT's construction of a new span bridge, removal of the fill approach, guardrail construction, and topographic construction changes, have caused Georgia Power to loss adequate access to these structures. Ultimately, the loss of access has limited Georgia Power's ability to inspect, maintain, and repair the Skidaway Island transmission line.

This Joint Public Notice announces a request for authorizations from both the U.S. Army Corps of Engineers and the State of Georgia. The applicant's proposed work may also require local governmental approval.

STATE OF GEORGIA

Water Quality Certification: The Georgia Department of Natural Resources, Environmental Protection Division, intends to certify this project at the end of 30 days in accordance with the provisions of Section 401 of the Clean Water Act, which is required for a Federal Permit to conduct activity in, on, or adjacent to the waters of the State of Georgia. Copies of the application and supporting documents relative to a specific application will be available for review and copying at the office of the Georgia Department of Natural Resources, Environmental Protection Division, Water Protection Branch, 4220 International Parkway, Suite 101, Atlanta, Georgia 30354, during regular office hours. A copier machine is available for public use at a charge of 25 cents per page. Any person who desires to comment, object, or request a public hearing relative to State Water Quality Certification must do so within 30 days of the State's receipt of application in writing and state the reasons or basis of objections or request for a hearing. The application can be reviewed in the Savannah District, US Army Corps of Engineers, Regulatory Division, 100 W. Oglethorpe Avenue Savannah, Georgia 31401-3640.

<u>State-owned Property and Resources</u>: The applicant may also require assent from the State of Georgia, which may be in the form of a license, easement, lease, permit or other appropriate instrument.

Marshland Protection: This notice also serves as notification of a request to alter coastal marshlands (under the provision of the Coastal Marshlands Protection Act, Georgia Laws, 1970, p. 939 and as amended), if required. Comments concerning this action should be submitted to the Ecological Services Section, Coastal Resources Division, Georgia Department of Natural Resources, 1 Conservation Way, Brunswick, Georgia 31523-8600 (Telephone 912-264-7218).

Georgia Coastal Management Program: Prior to the Savannah District Corps of Engineers making a final permit decision on this application, the project must be certified by the Georgia Department of Natural Resources, Coastal Resources Division, to be consistent with applicable provisions of the State of Georgia Coastal Management Program (15 CFR 930). Anyone wishing to comment on Coastal Management Program certification of this project should submit comments in writing within 30 days of the date of this notice to the Federal Consistency Coordinator, Ecological Services Section, Coastal Resources Division, Georgia Department of Natural Resources, One Conservation Way, Brunswick, Georgia 31523-8600 (Telephone 912-264-7218).

US ARMY CORPS OF ENGINEERS

The Savannah District must consider the purpose and the impacts of the applicant's proposed work, prior to a decision on issuance of a Department of the Army Permit.

<u>Cultural Resources Assessment</u>: Review of the latest published version of the National Register of Historic Places indicates that no registered properties or properties listed as eligible for inclusion are located at the site or in the area affected by the proposed work. Presently unknown archaeological, scientific, prehistorical or historical data may be located at the site and could be affected by the proposed work.

The proposed access road will impact the eastern edge of a prehistoric and historic shell midden site (site 9CH68), identified during studies to widen the Diamond Causeway. Previous shovel testing identified no artifacts in this portion of the site. Also, two previously recorded historic structures, both eligible for National Register of Historic Places (NRHP), are located within 1 mile of the project area. Neither of these structures is within the immediate vicinity or viewshed and would not be impacted by the project. Overall, the proposed project would have no adverse effect on cultural, archaeological, and or historic resources.

Essential Fish Habitat (EFH): This notice initiates the EFH consultation requirements of the Magnuson-Stevens Fishery Conservation and Management Act. The applicant's proposal would result in the destruction or alteration of approximately 0.51 acres of EFH utilized by various life stages of species comprising the red drum, shrimp, bluefish or snapper grouper management complexes. The applicant proposes to allocate funds to Skidaway Island State Park to offset impacts Essential Fish Habitat. Our initial determination is that the proposed action would not have an individual or cumulatively substantial adverse impact on EFH or federally managed fisheries in the Atlantic Ocean. Our final determination relative to project impacts to EFH and the need for mitigation measures are subject to review by and coordination with the NMFS and the South Atlantic Fisheries Management Council.

<u>Endangered Species</u>: Pursuant to Section 7(c) of the Endangered Species Act of 1973, as amended (16 U.S.C. 1531 et seq.), we request information from the U.S.

Department of the Interior, Fish and Wildlife Service, the U.S. Department of Commerce, the National Oceanic and Atmospheric Administration, and the National Marine Fisheries Service; or, any other interested party, on whether any species listed or proposed for listing may be present in the area.

Wetland 1 and 2 within the site area contains possible foraging habitat for wood stork (*Mycteria americana*). No wood storks have been observed within the project area. Loss of potential foraging habitat is anticipated with the proposed project. However, there is surrounding salt marsh habitat available. Therefore the Corps has made an initial determination that the proposed project would have a may affect, not likely to adversely affect the wood stork and requests concurrence from the U.S. Fish and Wildlife Service.

In addition, central portions of wetland 1 also contain possible habitat for shortnose sturgeon (*Acipenser brevirostrum*). However, this portion of wetland 1 would not be impacted by construction; therefore, the Corp's initial determination is that the proposed project would have no effect of shortnose sturgeon habitat.

<u>Public Interest Review</u>: The decision whether to issue a permit will be based on an evaluation of the probable impact including cumulative impacts of the proposed activity on the public interest. That decision will reflect the national concern for both protection and utilization of important resources. The benefit, which reasonably may be expected to accrue from the proposal, must be balanced against its reasonably foreseeable detriments. All factors, which may be relevant to the proposal will be considered including the cumulative effects thereof; among those are conservation, economics, aesthetics, general environmental concerns, wetlands, historic properties, fish and wildlife values, flood hazards, flood plain values, land use, navigation, shoreline erosion and accretion, recreation, water supply and conservation, water quality, energy needs, safety, food and fiber production, mineral needs, considerations of property ownership and in general, the needs and welfare of the people.

Consideration of Public Comments: The U.S. Army Corps of Engineers is soliciting comments from the public; federal, state, and local agencies and officials; Native American Tribes; and other interested parties in order to consider and evaluate the impacts of this proposed activity. Any comments received will be considered by the U.S. Army Corps of Engineers to determine whether to issue, modify, condition or deny a permit for this proposal. To make this decision, comments are used to assess impacts on endangered species, historic properties, water quality, general environmental effects, and the other public interest factors listed above. Comments are used in the preparation of an Environmental Assessment and/or an Environmental Impact Statement pursuant to the National Environmental Policy Act. Comments are also used to determine the need for a public hearing and to determine the overall public interest of the proposed activity.

<u>Application of Section 404(b)(1) Guidelines</u>: The proposed activity involves the discharge of dredged or fill material into the waters of the United States. The Savannah

District's evaluation of the impact of the activity on the public interest will include application of the guidelines promulgated by the Administrator, Environmental Protection Agency, under the authority of Section 404(b) of the Clean Water Act.

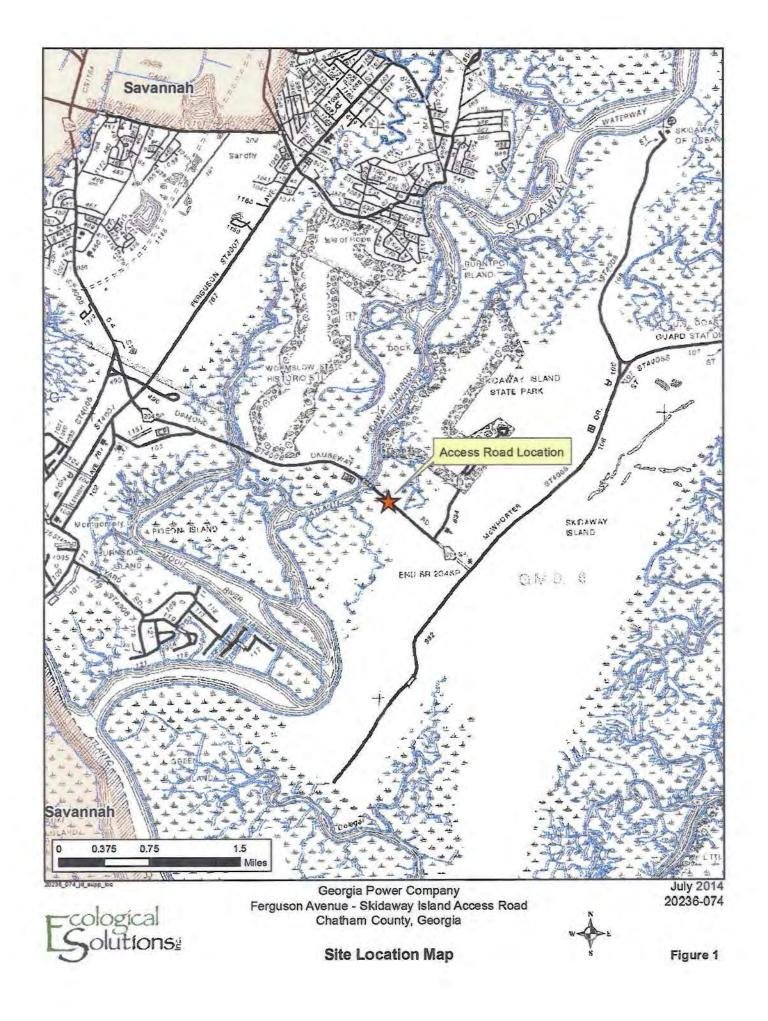
<u>Public Hearing</u>: Any person may request, in writing, within the comment period specified in this notice, that a public hearing be held to consider this application for a Department of the Army Permit. Requests for public hearings shall state, with particularity, the reasons for requesting a public hearing. The decision whether to hold a public hearing is at the discretion of the District Engineer, or his designated appointee, based on the need for additional substantial information necessary in evaluating the proposed project.

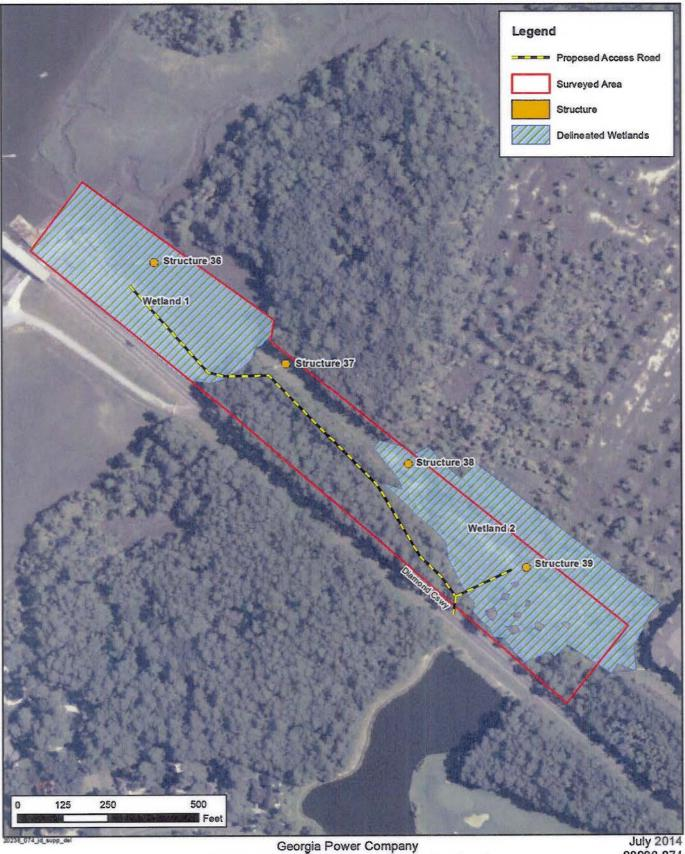
<u>Comment Period</u>: Anyone wishing to comment on this application for a Department of the Army Permit should submit comments in writing to the Commander, U.S. Army Corps of Engineers, Savannah District, Attention: Sherelle D. Reinhardt, 100 W. Oglethorpe Avenue, Savannah, Georgia 31401-3640, no later than 30 days from the date of this notice. Please refer to the applicant's name and the application number in your comments.

If you have any further questions concerning this matter, please contact Ms. Sherelle Reinhardt, Project Manager, Coastal Branch at 912-652-5964.

**Encls

- 1. Site Location Map (Figure 1, 1 page)
- 2. Jurisdictional Areas Map (Figure 3, 1 page)
- 3. Ferguson Skidaway Island Transmission Line Access Drive / Proposed Wetland Impact Exhibits, Savannah, Georgia (Sheets 1 9)







Ferguson Avenue - Skidaway Island Access Road Chatham County, Georgia

Jurisdictional Areas Map




20236-074

Figure 3

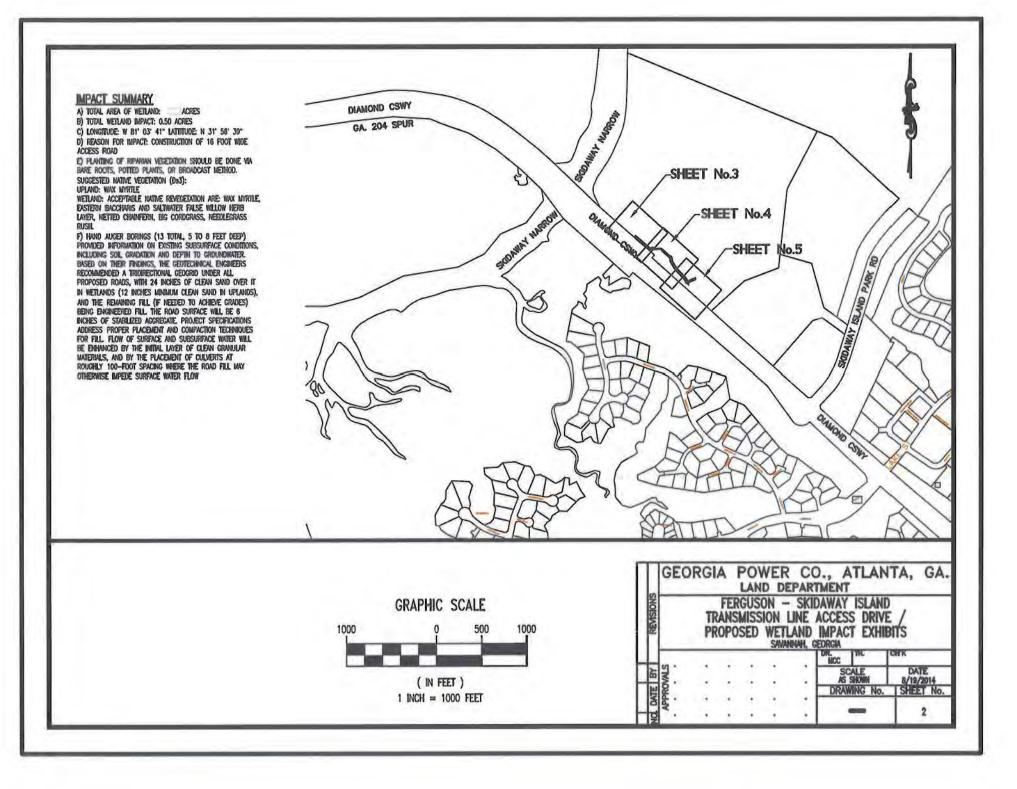
SHEET INDEX:

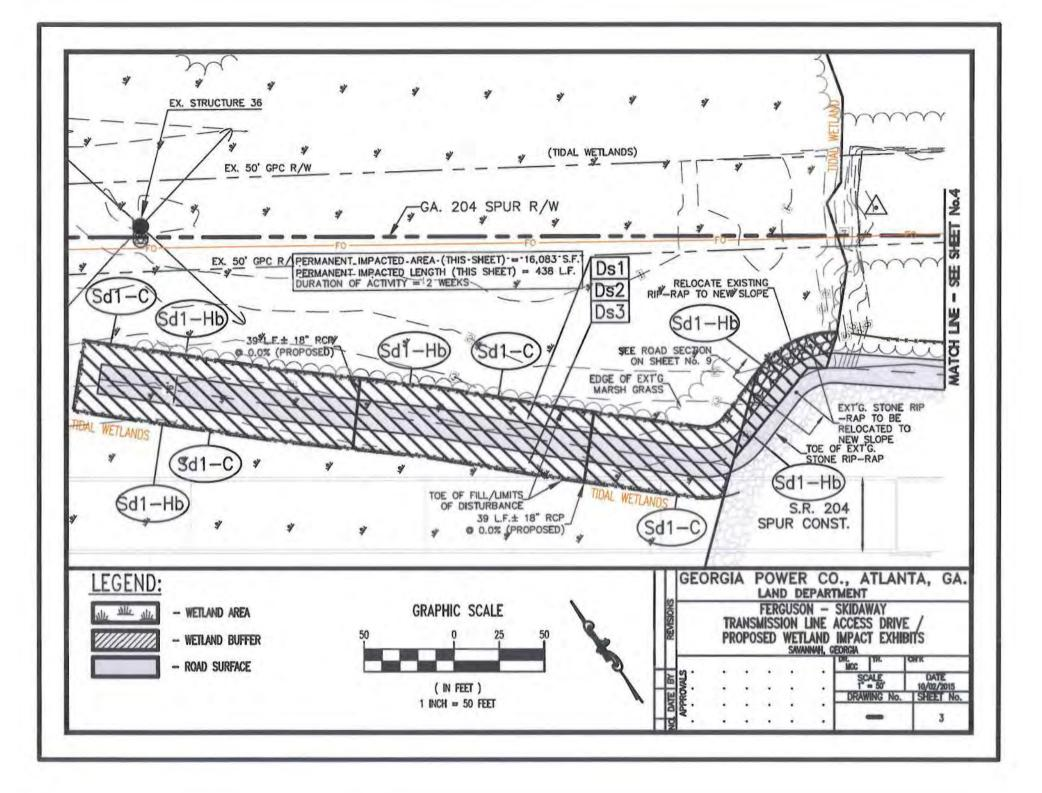
- 1. VICINITY MAP
- 2. KEY MAP
- 3. PLAN VIEW
- 4. PLAN VIEW
- 5. PLAN VIEW
- 6. WETLAND FILL SECTION
 7. UPLAND FILL SECTION
- 8. HYDROLOGIC CONNECTION SECTION

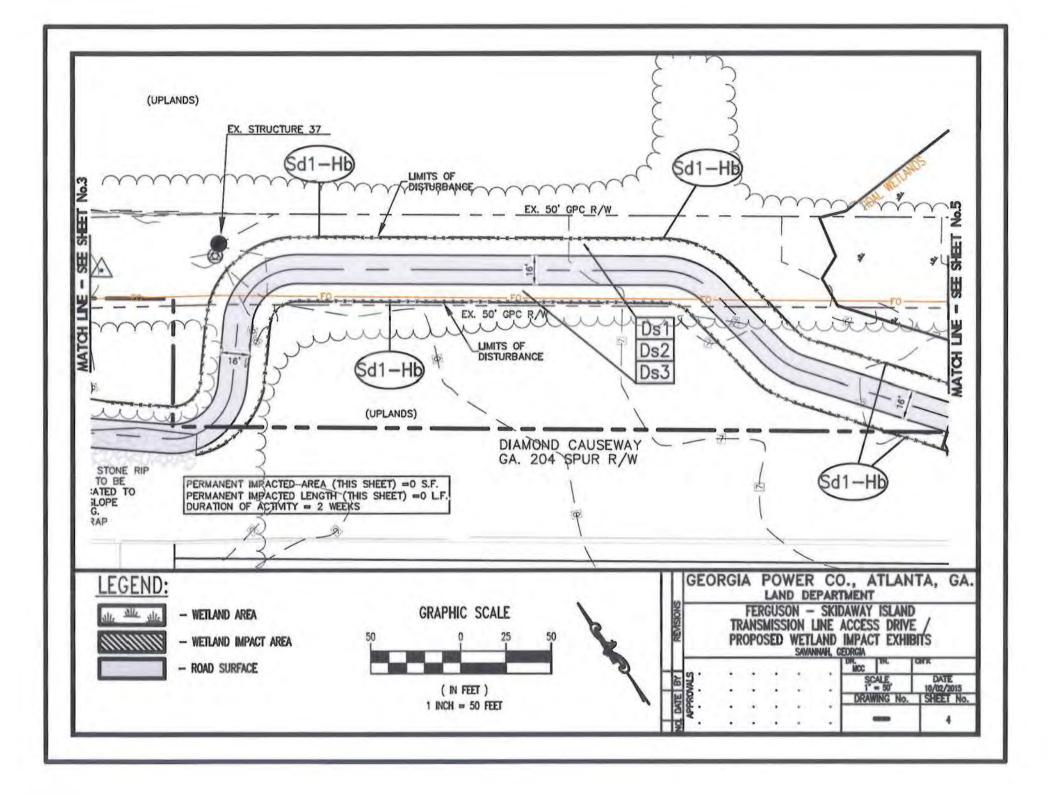


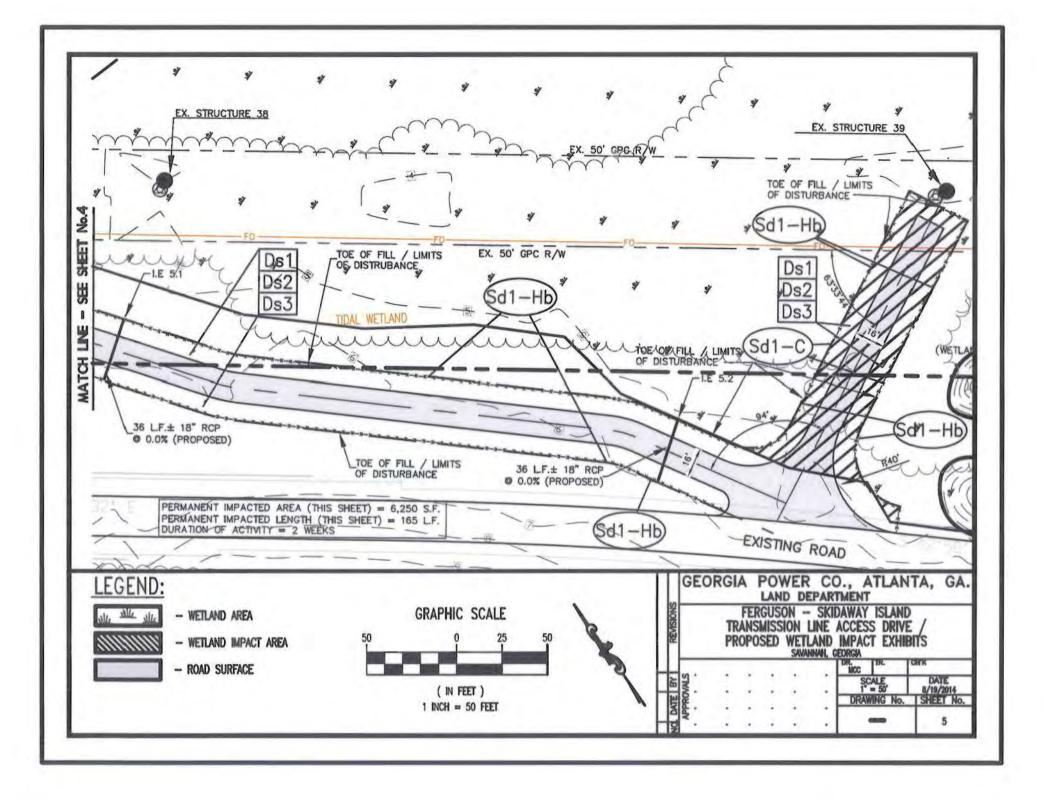




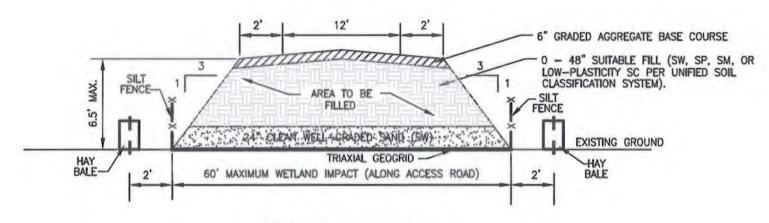








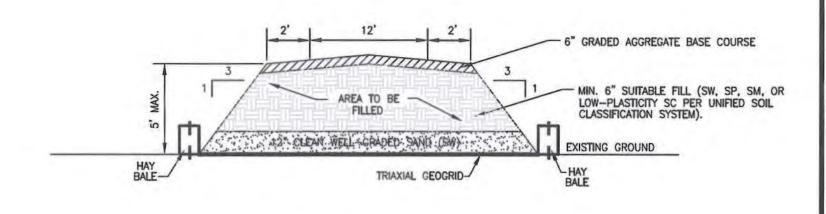
NOTE: MINIMUM ROADWAY SURFACE ELEVATION SHALL BE 7.0



WETLAND FILL SECTION NOT TO SCALE

TOTAL VOLUME OF WETLAND FILL = 3,000 CY.±

	GEO	RGL	A I	POV	WER D DE	CC	O., A	TLA	NTA,	GA.
EVISION		TR	FER	GUSI	ON -	LINE	DAWAY ACCES	ISLAI S DRI	VE /	
	_	TW	-		SAVA	NNAH, C	EORGIA	TR.	CHIK	_
26	INS .				SAVA	NNAH, G	EORGIA DR. MCC	TR.	CHYK	ATE 0/2014
DATE BY	PPROVALS				SAVA	NNAH, C	EORGIA DR. MCC SC DRAM	IR. CALE ALS. WING No	OFFK B/1 D. SHI	ATE 9/2014 EET No.

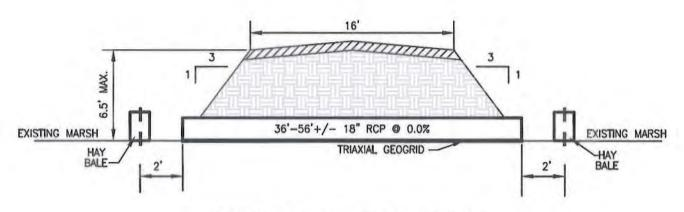


UPLAND FILL SECTION NOT TO SCALE

	GEO	RGIA	I	POV	VER D DE	CO.,	A	TLAN	VTA,	GA.
REVISIONS		TRA PRO	ER NSI PO	GUSI MSS SED	METL NON L	SKEDAV NE ACI AND IM	YAY CESS PACT	SLAN Driv Driv	E / Bits	
Ц		- 6			SHANA	DR.	oc.	IR.	CHIK	
à	OVALS						SCA ILT.	LE S	8/19/	TE. /2014

NOTE: 1. MINIMUM ROADWAY SURFACE ELEVATION SHALL BE 7.0

2. SET PIPE INVERT ELEVATION AT EXT'G. MARSH SURFACE ELEVATIONS.



HYDROLOGIC CONNECTION SECTION NOT TO SCALE

	0	EO	RGIA	. 1	PO\ LAN	VER D DE	CC	D., A	TLA	NTA,	GA.
NAME AND ADDRESS OF	KEVISION		TRA	PER MSI	GUSI MISS SED	ON - BON I	SKI LINE LAND	DAWAY ACCES IMPAC	ISLA S DRI T EX	WE /	
н			0.5%		7.7	SAVA	NMMA C	FORGIA			
Ц	-	-	0.000	-		SAVA	NNAH, G	EORGIA DR. MCC	TR.	CHR	
	MAIS	1	•			SAVAI	NNAH, G	DR. MCC	TIR.	OFFR DA	TE /2014
	PROVALS		:			SAVA	NNAH, G	EORGIA DR. MCC SC DRAI	CALE KT.S. WING No	DA 8/19 0. SHE	/2014 ET No.

